





Proposed Development Area

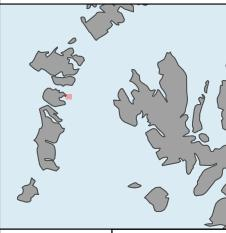
North Point

(BNG: 89757'E, 852644'N)

O Proposed Pens

Example Feed Barge

250 500 m

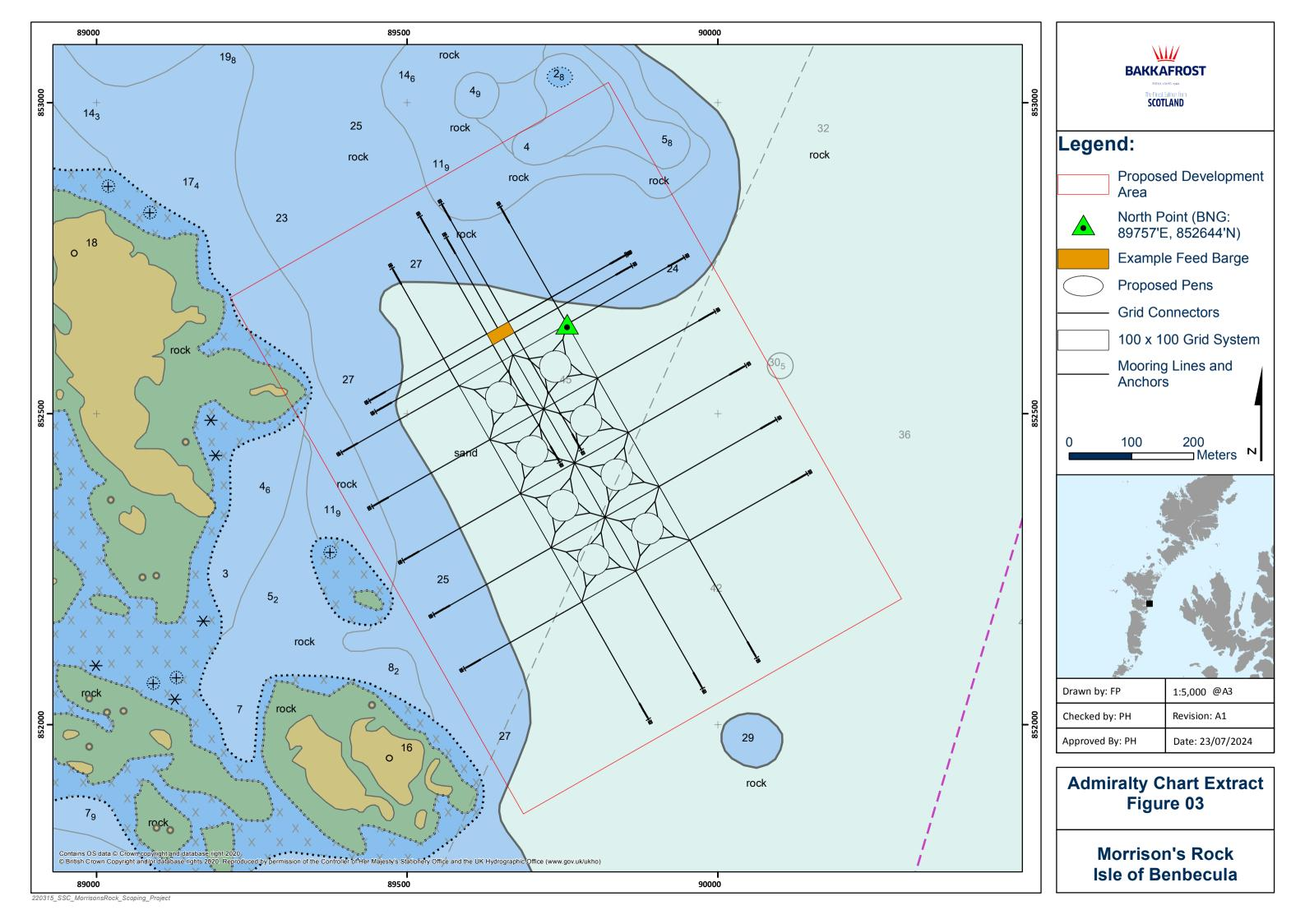


1:500,000 @ A3 Date: 22/07/2024 Checked by: PH

Approved by: PH Revision: A1

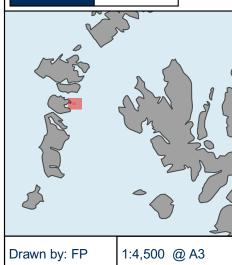
> **Proposed Farm** Layout Figure 02

**Morrison's Rock** Isle of Benbecula





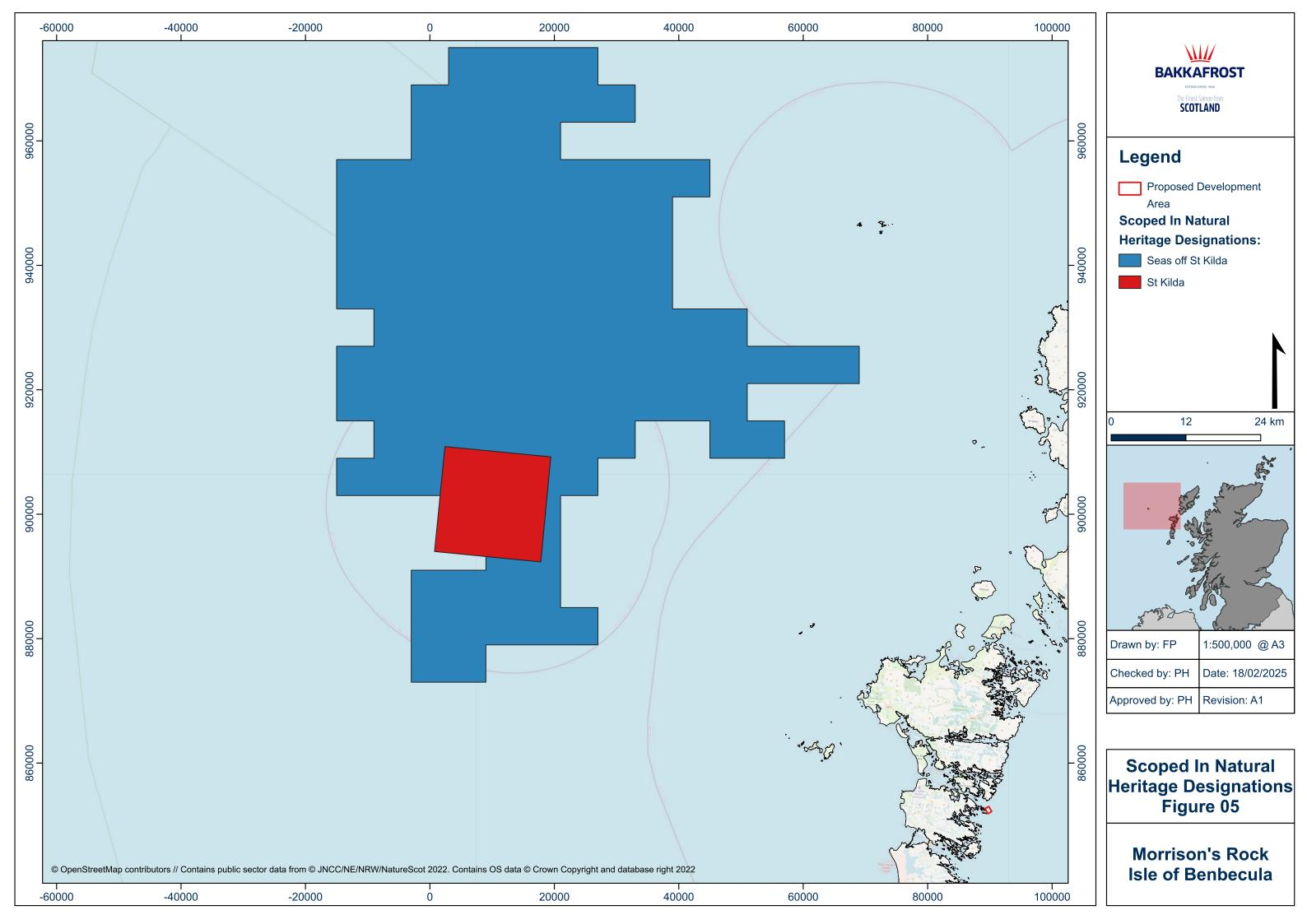


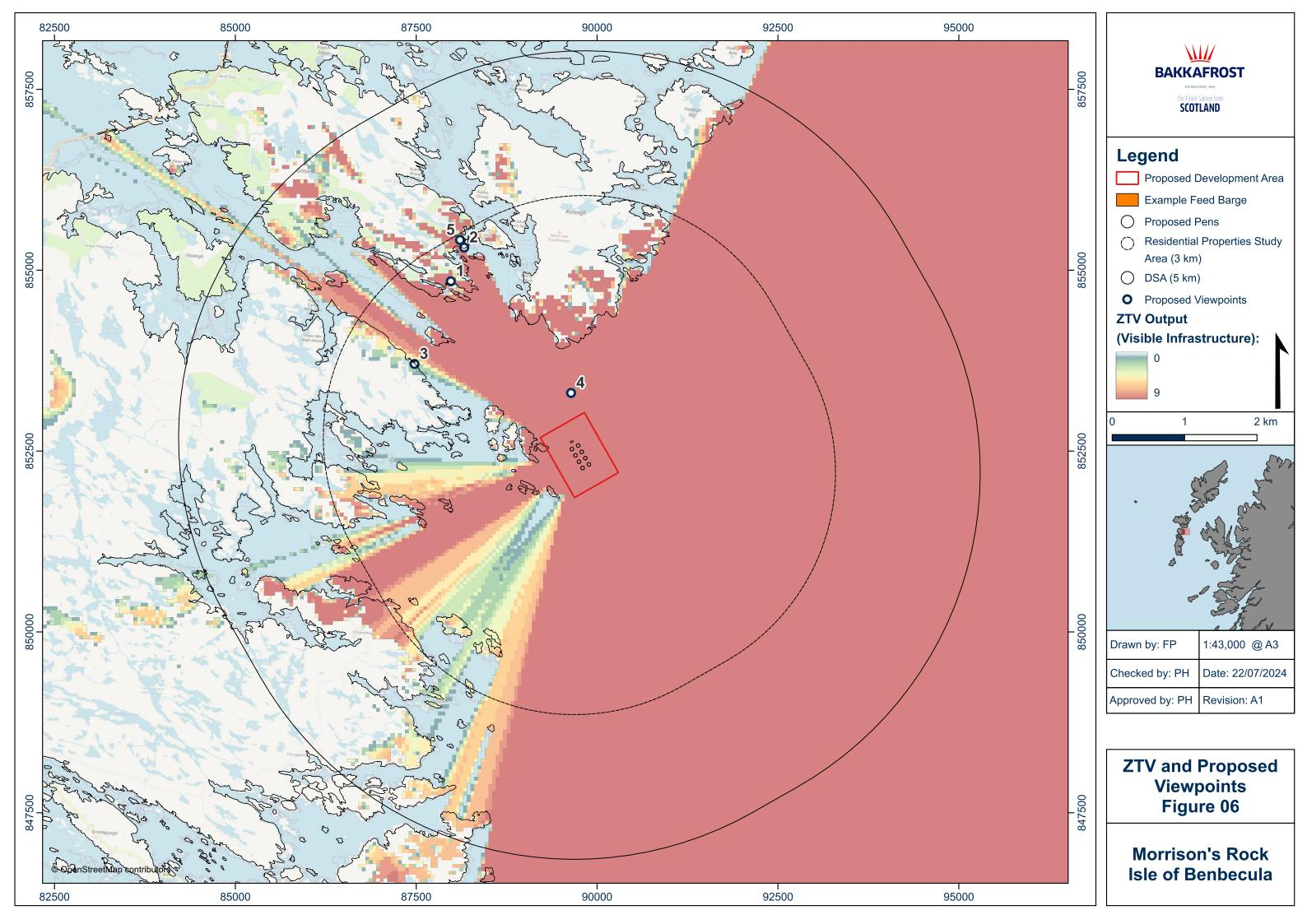


Checked by: PH Date: 22/07/2024
Approved by: PH Revision: A1

# Schematic Diagram Figure 04

Morrison's Rock Isle of Benbecula





## **Metadata**

#### DEM

Source: OS Terrain® 50 (https://osdatahub.os.uk/downloads/open/Terrain50);

Format: ASCII Grid and GML; and

Geographic Range: NF74, NF75, NF84, NF85, NF86, NF95, and NF96.

#### **Pen Dimensions**

Number of Pens: 8;

Circumference: 160 m;

Diameter: 50.93 m; and

Height: 8.00 m (height of proposed bird poles).

### **Barge Dimensions (Worst-case)**

Length: 40.00 m;

Width: 20.00 m; and

Height: 8.50 m.

