


Figure 1.12a
Viewpoint 1: Sea based view (1.5 km north of the Development)

North Gravir Fish Farm

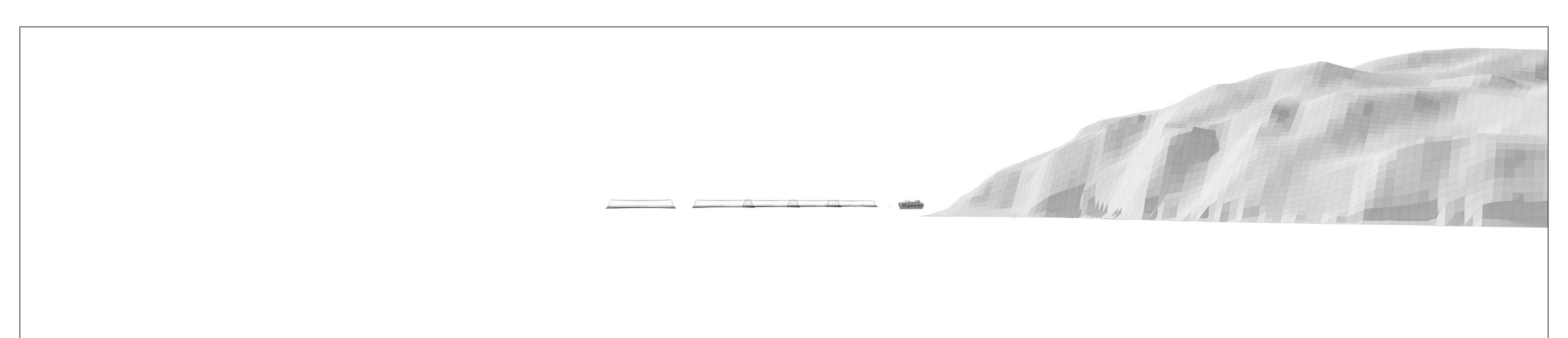


OS reference: 142198 E S AOD: 2.5 m Direction of view: 151° Distance to development: 1.5 km

Horizontal field of view: 90° (planar projection)
Principal distance: 812.5 mm
Paper size: 841 x 297 mm (half A1)
Correct printed image size: 820 x 182 mm

Lens: 50mm
Camera height: 1.5 m AGL
Date and time: 25/04/2023 09:50







OS reference: AOD: 142198 E 917508 N Direction of view: Distance to development: 1.5 km

Horizontal field of view: 53.5° (planar projection)
Principal distance: 812.5 mm Paper size: 841 x 297 mm (half A1)
Correct printed image size: 820 x 182 mm

Camera height: 1.5 m AGL
Date and time: 25/04/2023 09:50





Figure 1.12b Viewpoint 1: Sea based view (1.5 km north of the Development)



Figure 1.12c
Viewpoint 1: Sea based view (1.5 km north of the Development)

North Gravir Fish Farm




ERM

OS reference: 142198 E S AOD: 2.5 m Direction of view: 151° Distance to development: 1.5 km

Horizontal field of view: 53.5° (planar projection)
Principal distance: 812.5 mm
Paper size: 841 x 297 mm (half A1)
Correct printed image size: 820 x 182 mm







OS reference: 141958 E 917244 N
AOD: 2.5 m
Direction of view: 140°
Distance to development: 1.5 km

Horizontal field of view:
Principal distance:
Paper size:
Correct printed image size:

90° (planar projection)
812.5 mm
841 x 297 mm (half A1)
820 x 182 mm

Camera height: 1.5 m AGL
Date and time: 25/04/2023 09:55








Figure 1.13b
Viewpoint 2: Sea based view (1.5 km north west of the Development)

North Gravir Fish Farm





OS reference: 141958 E 91724
AOD: 2.5 m
Direction of view: 140°
Distance to development: 1.5 km

Horizontal field of view:
Principal distance:
Paper size:

Correct printed image size:

53.5° (planar projection)
812.5 mm
841 x 297 mm (half A1)
820 x 182 mm


 ° (planar projection)
 Camera:
 Nikon D3

 5 mm
 Lens:
 50mm

 x 297 mm (half A1)
 Camera height:
 1.5 m AGL

 x 182 mm
 Date and time:
 25/04/2023 09:55







OS reference: 141958 E 917244 N
AOD: 2.5 m
Direction of view: 140°
Distance to development: 1.5 km

Horizontal field of view:
Principal distance:
Paper size:
Correct printed image size:

53.5° (planar projection)
812.5 mm
841 x 297 mm (half A1)
820 x 182 mm

Camera: Nikon D3
Lens: 50mm
Camera height: 1.5 m AGL
Date and time: 25/04/2023 09:55





Figure 1.13c Viewpoint 2: Sea based view (1.5 km north west of the Development)




Figure 1.14a
Viewpoint 3: Sea based view (4.7 km north of the Development)

North Gravir Fish Farm



OS reference: AOD: Direction of view: 194° S
Distance to development: 4.7 km Horizontal field of view: 90° (planar projection)
Principal distance: 812.5 mm
Paper size: 841 x 297 mm (half A1)
Correct printed image size: 820 x 182 mm







144213 E 920591 N 2.5 m 194° S OS reference: AOD: Direction of view: Distance to development: 4.7 km

Horizontal field of view: 53.5° (planar projection) Principal distance: 812.5 mm
Paper size: 841 x 297 mm Paper size: 841 x 297 mm (half A1)
Correct printed image size: 820 x 182 mm

Camera height: 1.5 m AGL
Date and time: 25/04/2023 09:36

BAKKAFROST The Finest Salmon from **SCOTLAND**



Figure 1.14b
Viewpoint 3: Sea based view (4.7 km north of the Development)



Figure 1.14c
Viewpoint 3: Sea based view (4.7 km north of the Development)


North Gravir Fish Farm

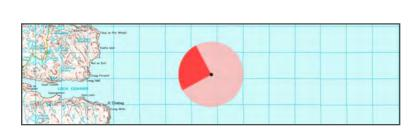


ERM

OS reference: AOD: Direction of view: 194° S
Distance to development: 4.7 km Horizontal field of view: 53.5° (planar projection)
Principal distance: 812.5 mm
Paper size: 841 x 297 mm (half A1)
Correct printed image size: 820 x 182 mm



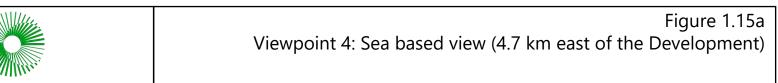




OS reference: 146722 E 915189 N
AOD: 2.5 m
Direction of view: 282° W
Distance to development: 3.7 km

Horizontal field of view: 90° (planar projection)
Principal distance: 812.5 mm
Paper size: 841 x 297 mm (half A1)
Correct printed image size: 820 x 182 mm








Figure 1.15b
Viewpoint 4: Sea based view (4.7 km east of the Development)

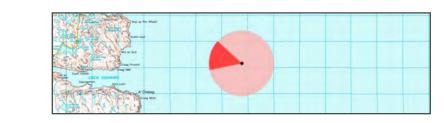
North Gravir Fish Farm



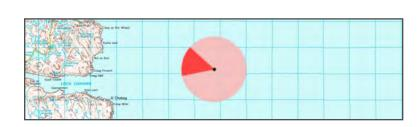


OS reference: 146722 E 915189 N
AOD: 2.5 m
Direction of view: 282° W
Distance to development: 3.7 km

Horizontal field of view: 90° (planar projection)
Principal distance: 812.5 mm
Paper size: 841 x 297 mm (half A1)
Correct printed image size: 820 x 182 mm







OS reference: 146722 E 915189 N
AOD: 2.5 m
Direction of view: 282° W
Distance to development: 3.7 km

Horizontal field of view: 90° (planar projection)
Principal distance: 812.5 mm
Paper size: 841 x 297 mm (half A1)
Correct printed image size: 820 x 182 mm



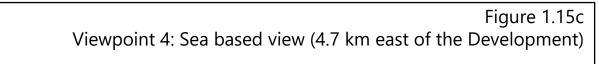




Figure 1.16a Viewpoint 5: Calbost.


North Gravir Fish Farm





OS reference: 141255 E 9
AOD: 29.5 m
Direction of view: 123° SE
Distance to development: 2.1 km

Horizontal field of view: 53.5° (planar projection)
Principal distance: 812.5 mm
Paper size: 841 x 297 mm (half A1)
Correct printed image size: 820 x 182 mm



Computer Generated Wireline Of Proposed Development - Showing No Visibility



OS reference: 141255 E 917130 N
AOD: 29.5 m
Direction of view: 123° SE
Distance to development: 2.1 km

Horizontal field of view: 53.5° (planar projection)
Principal distance: 812.5 mm
Paper size: 841 x 297 mm (half A1)
Correct printed image size: 820 x 182 mm

Camera height: 1.5 m AGL
Date and time: 25/04/2023 11:25



Figure 1.16b Viewpoint 5: Calbost.



Figure 1.17a
Viewpoint 6: Calbost (North)

North Gravir Fish Farm





OS reference: 141369 E 917332 N
AOD: 41.5 m
Direction of view: 130° SE
Distance to development: 2.1 km

Horizontal field of view:


Principal distance:

Paper size:

Correct printed image size:

90° (planar projection)
812.5 mm
841 x 297 mm (half A1)
820 x 182 mm





Computer Generated Wireline Of Proposed Development - Showing No Visibility



OS reference: 141369 E 917332 N
AOD: 41.5 m
Direction of view: 130° SE
Distance to development: 2.1 km

Horizontal field of view: 90° (planar projection)
Principal distance: 812.5 mm
Paper size: 841 x 297 mm (half A1)
Correct printed image size: 820 x 182 mm

Camera height: 1.5 m AGL
Date and time: 25/04/2023 11:34





Figure 1.17b Viewpoint 6: Calbost (North)